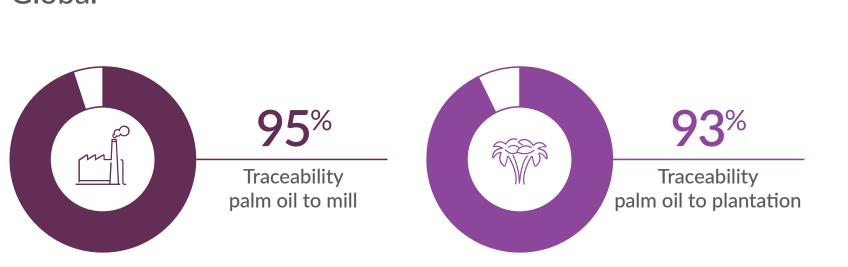
## Palm Oil

2023 Full Year, Updated on June 20th, 2024

Numbers from January - December 2023, scores calculated on data availability at cut off time.

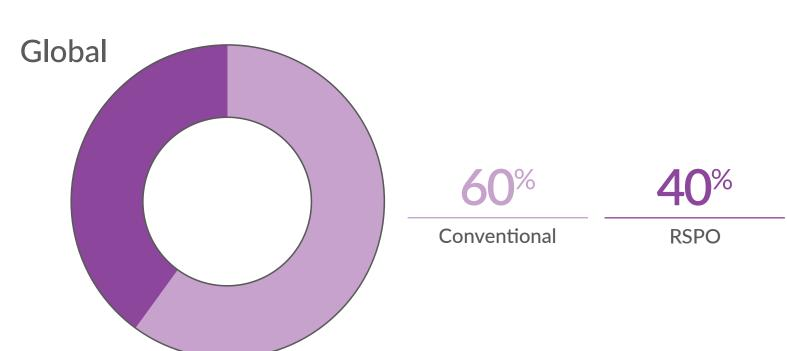
## Traceability on global & regional level

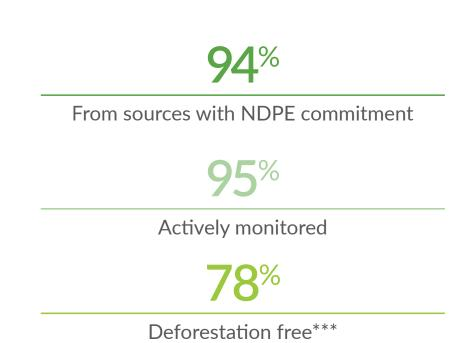
#### Global



North America	100%	99%
	Palm oil to mill	Palm oil to plantation
Europe	100%	98%
	Palm oil to mill	Palm oil to plantation
Latin America	100%	98%
	Palm oil to mill	Palm oil to plantation
Asia, Middle East and Africa	87%	85%
	Palm oil to mill	Palm oil to plantation

## Certified volumes sourced (market driven)





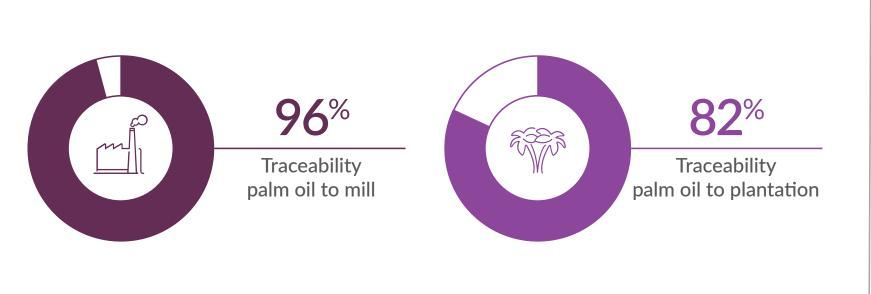
0%

**ISCC** 

### **Palm Kernel**

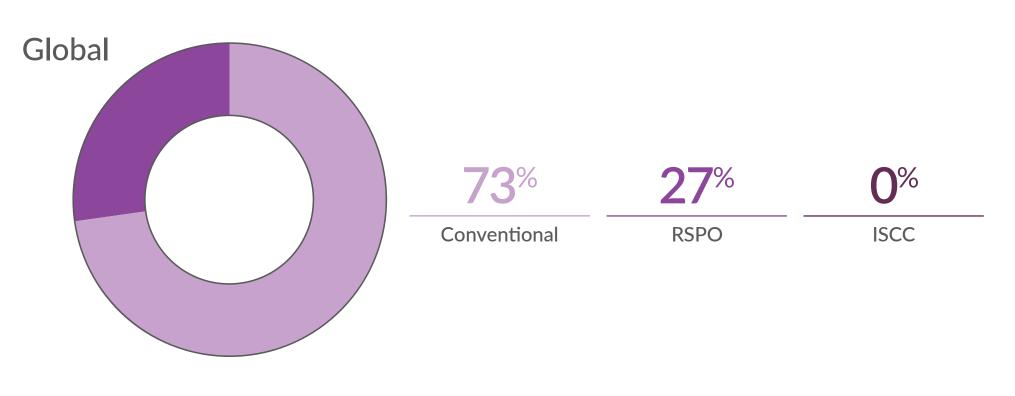
## Traceability on global & regional level

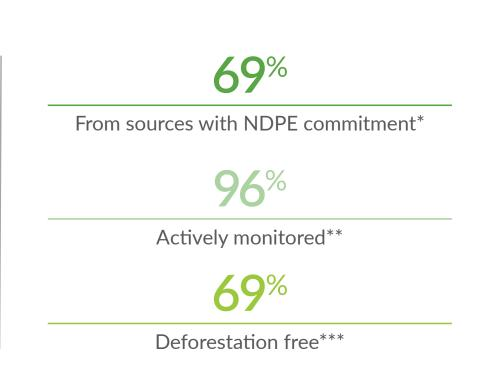
#### Global



North America	100% O Palm oil to mill	96% Palm oil to plantation
Europe	96% Palm oil to mill	90% Palm oil to plantation
Latin America	99% O Palm oil to mill	97% O Palm oil to plantation
Asia, Middle East and Africa	93% O Palm oil to mill	72% Palm oil to plantation

## Certified volumes sourced (market driven)





- \* From sources with NDPE commitment equal or stronger to set minimum requirements.
- \*\* Actively Monitored by Satelligence, Google Earth Engine, and EarthEqualizer via optical and radar satellites.

Reporting of Land Use Change alerts on bi-weekly basis. Includes RSPO IP certified mills.

\*\*\* Deforestation Free equals 'delivering' under the <a href="NDPE IRF method">NDPE IRF method</a>.

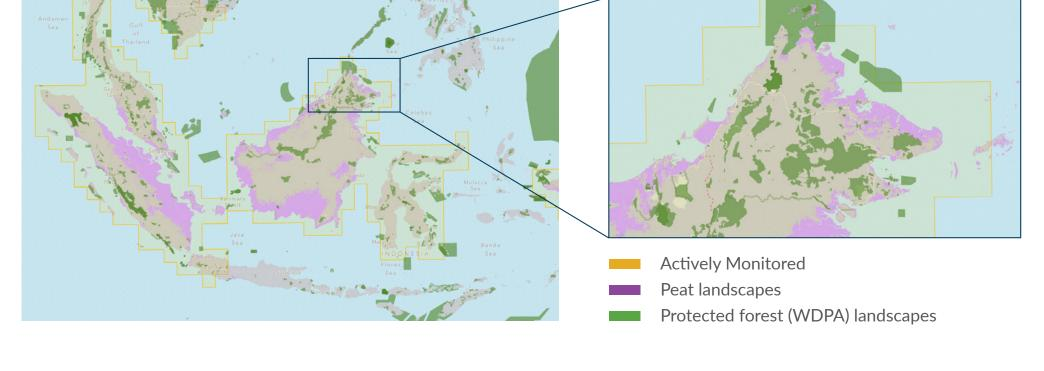
Deforestation free equals delivering under the HDFE IN Method


## Verification

Since the end of 2017 we have actively monitored Peninsula and Sabah in Malaysia using satellites.

- On a bi-weekly basis we check an area of 30 Million hectares for land use change by analyzing near real time satellite images.
- Using our powerful GIS platform combining forest and peat maps with the latest Sentinel-2 images, we are actionable on alerts and we follow up with suppliers and stakeholders if necessary.

You can find more details on the way we expand the monitored area <u>here</u>.





Powered by Esri

# Transparency We commit to transparency in every action we take and every report

we provide. You can find our way of calculating the figures shown in this dashboard in this <u>protocol</u>.



1554

**71** 

Direct Sourcing Indirect Sourcing

# Mill lists

